











Binod Basnet, P.E. Project Manager FDOT District Four





Amin Ahmed, P.E

Consultant Project Manager

Stanley Consultants, Inc.



Billy Canedo
Communications Officer
FDOT District Four



Renaud Olivier, P.E.
Senior Drainage Engineer
Stanley Consultants, Inc.



Grace Ducanis
Deputy Communications Officer
FDOT District Four



Cyndy Kendrick, PE Senior Roadway Engineer Stanley Consultants, Inc.



Liliana Perez
Public Involvement Specialist
Stanley Consultants, Inc.





From Southern Town Limits of Hillsboro Beach to SE 3<sup>rd</sup> Street Broward County, Florida

# WHY HYBRID (VIRTUAL/IN-PERSON) MEETING







- Public Hybrid Meetings format combines face-to-face and virtual meeting components
- > Provide Opportunity to Attendees to Participate from different locations
- > Provide Multiple Ways to share information and solicit input
- > No Cost to the Public to log-in or dial-in to the meeting





From Southern Town Limits of Hillsboro Beach to SE 3<sup>rd</sup> Street Broward County, Florida

### **AGENDA**

#### **MEETING FORMAT**

- Presentation
- Questions and Answers (Q&A) Session

 This Meeting will be recorded and made available afterwards using the same meeting link on the invite and on the project website









From Southern Town Limits of Hillsboro Beach to SE 3rd Street **Broward County, Florida** 

## **QUESTIONS & ANSWER**



**In-Person Attendees are** encouraged to fill out the comment card available



Computer audio Microphone Array (Realtek High Defi... > <1) = 1 Speakers (Realtek High Definition Au... > Talking: Rusty Ennemoser Comment / **Ouestions** [Enter a auestion for staff] Control Panel Webinar ID: 809-804-275 This session is being recorded. GoToWebinar

Questions and comments can be entered into the **COMMENT** feature for the team to address directly

**HERE** 





From Southern Town Limits of Hillsboro Beach to SE 3<sup>rd</sup> Street Broward County, Florida

### **PUBLIC COMMENT**

### **During meeting**

Type comments or questions in the Questions panel on the control panel.

### After meeting

1. Binod.Basnet@dot.state.fl.us



2. Fort Lauderdale, FL 33309



3. (954) 777-4146 / (866) 336-8435 ext. 4146



Please submit your comments/questions by: August 11<sup>th</sup> 2021

Meeting Website:

https://register.gotowebinar.com/register/9019008424446137357





From Southern Town Limits of Hillsboro Beach to SE 3<sup>rd</sup> Street Broward County, Florida

### **PUBLIC MEETING NOTIFICATIONS**









Public Notifications sent to the property owners

Florida Administrative Code & Florida Administrative Register

**Social Media** 

FDOT Website
https://www.d4fdot.com/bcfdot/sr\_a1a\_
mobility\_improvements\_project.asp



From Southern Town Limits of Hillsboro Beach to SE 3<sup>rd</sup> Street
Broward County, Florida

### VI Non-Discrimination Statement of Contacts

The Florida Department of Transportation is required to comply with various non-discrimination laws and regulations, including Title VI of the Civil Rights Act of 1964.

Public participation is solicited without regard to race, color, national origin, age, sex, religion, disability, or family status.

Persons wishing to express concerns about Title VI may do so by contacting either:

<u>District IV Title VI Coordinator</u>, Florida Department of Transportation

Sharon SinghHagyan
3400 West Commercial Boulevard
Fort Lauderdale, FL 33309
(954) 777-4190 Sharon.SinghHagyan@dot.state.fl.us

Statewide Title VI Coordinator,
Florida Department of Transportation
Jacqueline Paramore (850) 414-4753
Jacqueline.Paramore@dot.state.fl.us

https://www.fdot.gov/equalopportunity/

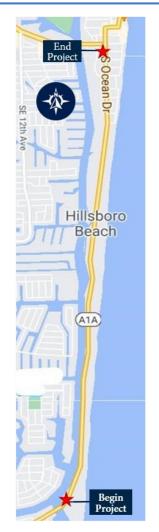


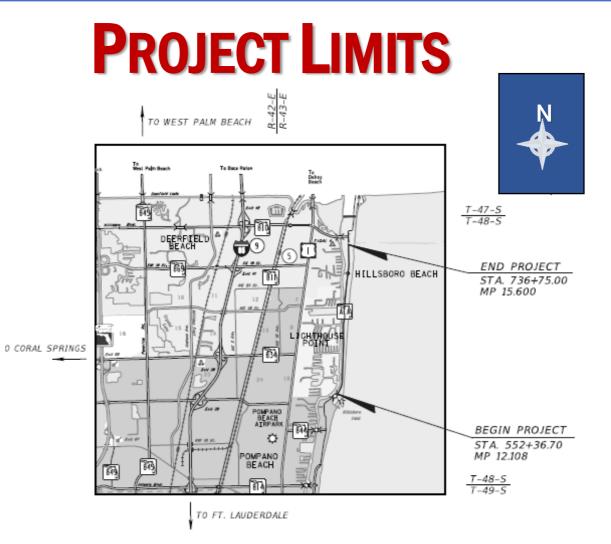














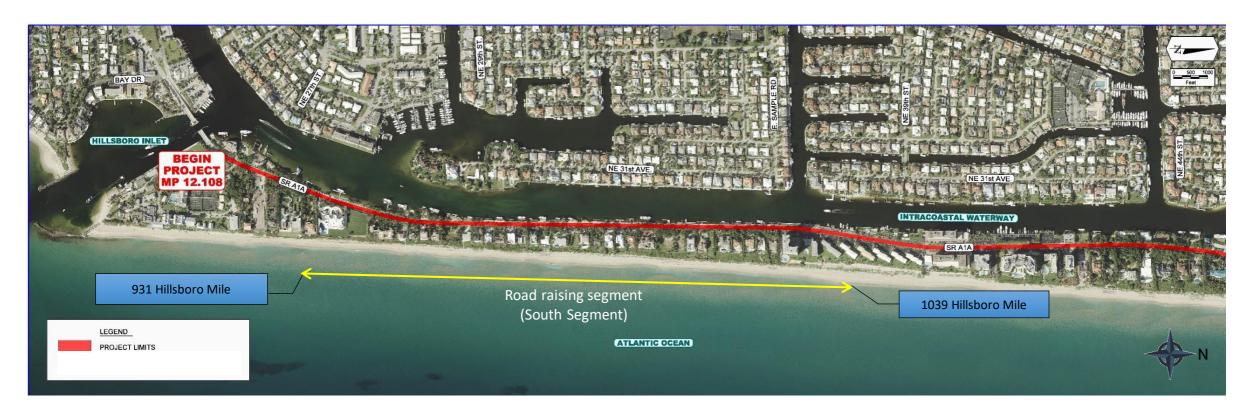




From Southern Town Limits of Hillsboro Beach to SE 3<sup>rd</sup> Street Broward County, Florida

### **PROJECT LIMITS**

(within the Town of Hillsboro Beach)







From Southern Town Limits of Hillsboro Beach to SE 3<sup>rd</sup> Street Broward County, Florida

### **PROJECT LIMITS**

(within the Town of Hillsboro Beach & City of Deerfield Beach)







From Southern Town Limits of Hillsboro Beach to SE 3<sup>rd</sup> Street Broward County, Florida

### **PROPOSED IMPROVEMENTS OVERVIEW**

**PROJECT LENGTH: 3.5 MILES** 

LIMITS: FROM SOUTHERN TOWN LIMIT OF HILLSBORO BEACH TO SE 3RD STREET

- > PAVE EXISTING TRAVEL LANES AND SHOULDERS
- > PROVIDE CONTINUOUS PAVED SHOULDERS FOR BIKE LANES
- > ADD SIDEWALK and CURB & GUTTER (west side) Opal Towers to SE 10th Street
- > ADD RRFB (Rectangular Rapid Flashing Beacon) at MID-BLOCK PED. CROSSINGS
- > RAISE LOW-GRADE ROADWAY SEGMENTS (south end) TO MITIGATE KING TIDE FLOODING ADJACENT TO INTRACOASTAL WATERWAY





From Southern Town Limits of Hillsboro Beach to SE 3<sup>rd</sup> Street Broward County, Florida

### **PROPOSED IMPROVEMENTS OVERVIEW**

### CONTINUOUS PAVED SHOULDERS (DESIGNATED BIKE LANES)











From Southern Town Limits of Hillsboro Beach to SE 3<sup>rd</sup> Street
Broward County, Florida

### PROPOSED IMPROVEMENTS OVERVIEW

### RECTANGULAR RAPID FLASHING BEACON (RRFB) SIGN

- > PEDESTAL W/PUSH BUTTON / SOLAR-POWERED
- FIVE (5) MID-BLOCK PEDESTRIAN CROSSINGS W/IN TOWN OF HILLSBORO BEACH
  - 1043 HILLSBORO MILE
  - 1057 HILLSBORO MILE (DIAMOND HEAD CONDO)
  - 1167 HILLSBORO MILE (ISLAND HOUSE CONDO)
  - 1221 HILLSBORO MILE (SEA CLUB CONDO)
  - 1225 HILLSBORO MILE (ROYAL FLAMINGO VILLAS)







From Southern Town Limits of Hillsboro Beach to SE 3<sup>rd</sup> Street Broward County, Florida

### **PROPOSED IMPROVEMENTS OVERVIEW**

### RECTANGULAR RAPID FLASHING BEACON (RRFB) SIGN

- > PEDESTAL W/PUSH BUTTON / SOLAR-POWERED
- > Three (3) Mid-block Pedestrian Crossings within City of Deerfield Beach
  - 1991 S. OCEAN DRIVE (AT SE 10<sup>TH</sup> STREET S. OF EMBASSY SUITES HOTEL)
  - 596 S. OCEAN DRIVE (N. OF SE 6<sup>TH</sup> STREET)
  - 460 S. OCEAN DRIVE (S. OF SE 4<sup>TH</sup> STREET)



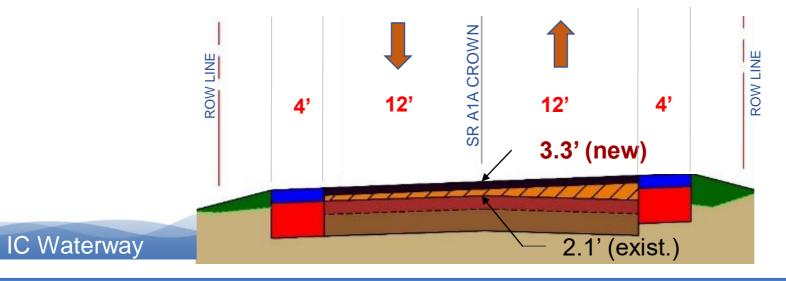


From Southern Town Limits of Hillsboro Beach to SE 3<sup>rd</sup> Street Broward County, Florida

### **PROPOSED IMPROVEMENTS OVERVIEW**

### RAISE LOW SEGMENTS AT SOUTH END OF PROJECT

- ➤ Raise road & slope pavement from east to west towards IC Waterway
- > Proposed road crown elev. 3.3 ft navd vs. 2.1 ft navd (existing)
- $\triangleright$  Approximate increase in road crown height by +1.2 ft



#### **Benefits:**

- Dissipates King Tide Flooding
- Eliminates rainfall ponding at low roadway segment





# REQUEST FOR LICENSE AGREEMENTS (L.A.)

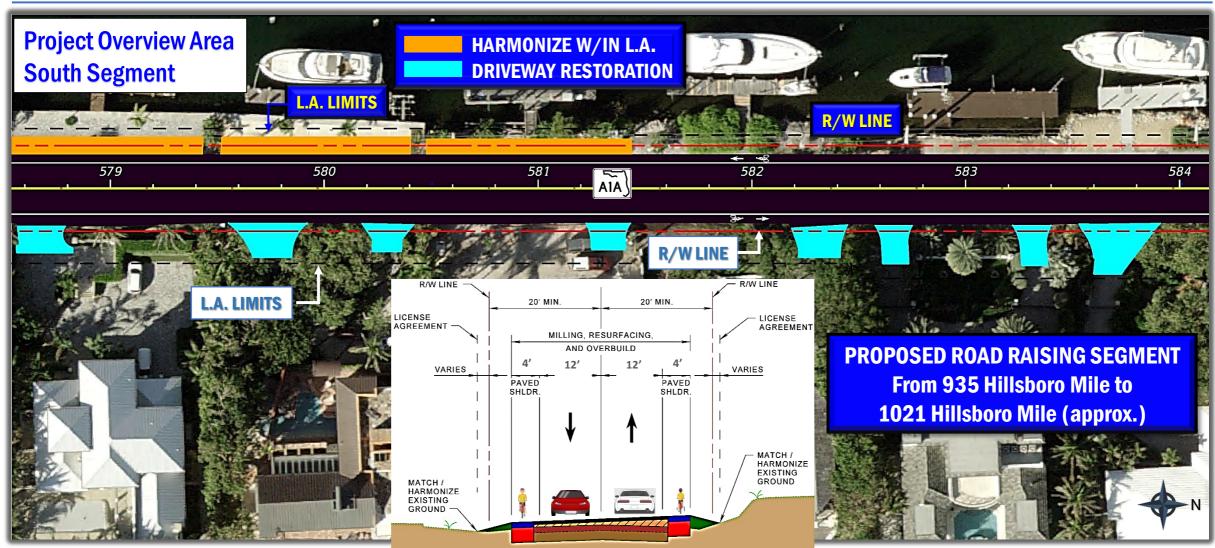
- > ROADWAY IMPROVEMENTS W/IN SR A1A RIGHT-OF-WAY (ROW)
- L.A. ALLOWS BLENDING W/PROPERTY OUTSIDE ROW (DRIVEWAY TIE-IN)
- > HARMONIZATION MAY HAVE POTENTIAL LANDSCAPE IMPACTS
- L.A. IS A SIGNED AGREEMENT BETWEEN FDOT & PROPERTY OWNER ALLOWING TEMPORARY ACCESS DURING CONSTRUCTION
- > PROPERTY OWNER OUTREACH FOR L.A. BY FDOT (IN PROGRESS)



Broward County, Florida



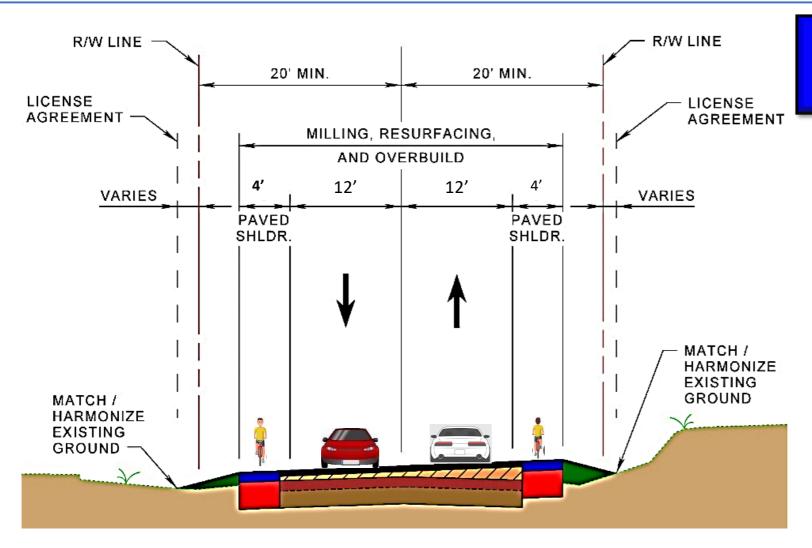








From Southern Town Limits of Hillsboro Beach to SE 3<sup>rd</sup> Street Broward County, Florida



PROPOSED ROAD RAISING SEGMENT
From 935 Hillsboro Mile to
1021 Hillsboro Mile (approx.)



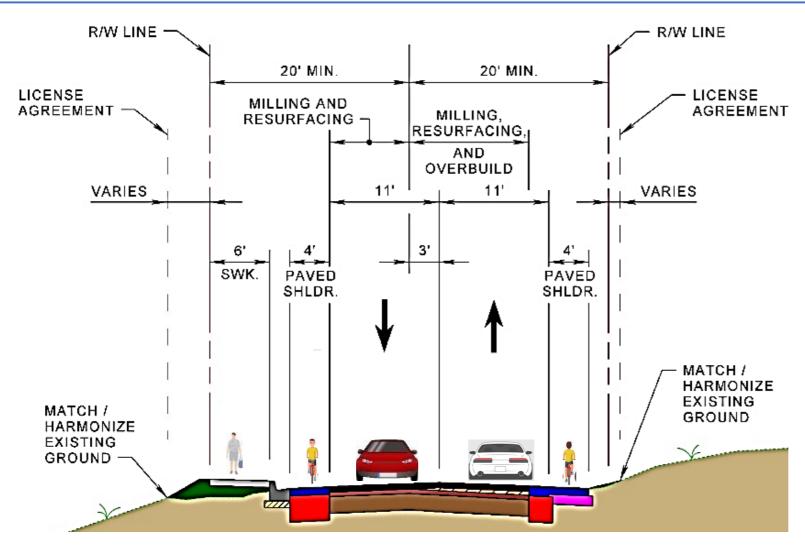








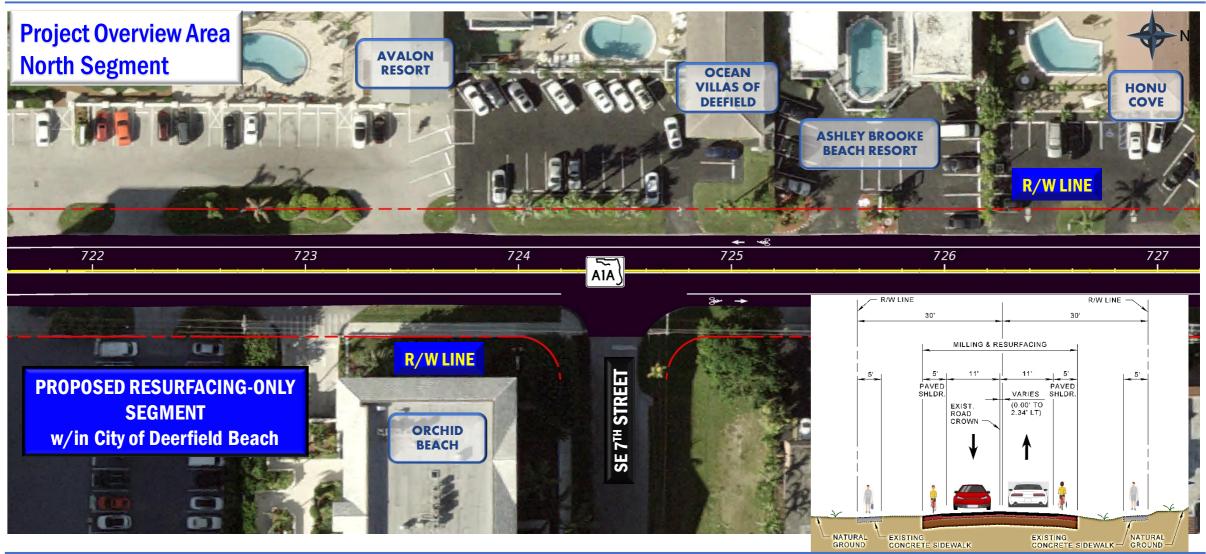
From Southern Town Limits of Hillsboro Beach to SE 3<sup>rd</sup> Street Broward County, Florida



PROPOSED WEST-SIDE CURB & GUTTER
w/SIDEWALK SEGMENT
From Opal Towers to SE 10<sup>th</sup> Street



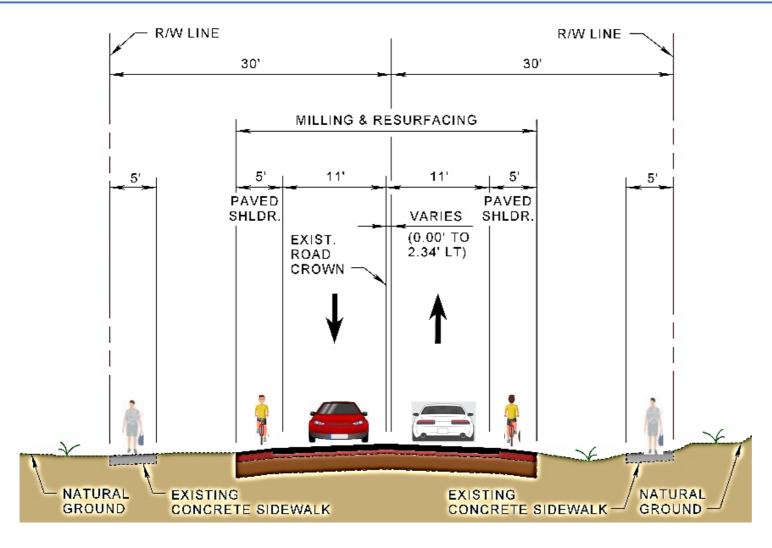








From Southern Town Limits of Hillsboro Beach to SE 3<sup>rd</sup> Street Broward County, Florida



PROPOSED RESURFACING-ONLY
SEGMENT
w/in City of Deerfield Beach





From Southern Town Limits of Hillsboro Beach to SE 3<sup>rd</sup> Street Broward County, Florida

### **CONSTRUCTION IMPACTS**

- Work will be done in phases to reduce the effects of construction on the community
- Temporary lane closure (Monday thru Friday) during off peak hours.
- Two-way traffic maintained at all times through flagger.
- Driveway/boat dock access will be maintained at all times.







From Southern Town Limits of Hillsboro Beach to SE 3<sup>rd</sup> Street
Broward County, Florida

# **CONSTRUCTION COST/SCHEDULE**

### **CONSTRUCTION INFORMATION**

- Anticipated Construction Start Date: Summer 2022
- Anticipated Completion: Fall 2023
- Construction Cost Estimate: \$6 million












From Southern Town Limits of Hillsboro Beach to SE 3<sup>rd</sup> Street Broward County, Florida

### **PROJECT DOCUMENTS**







https://www.d4fdot.com/bcfdot/sr\_a1a\_mobility\_improvements\_project.asp





From Southern Town Limits of Hillsboro Beach to SE 3<sup>rd</sup> Street Broward County, Florida

### PLEASE CONTACT US:

Deadline to submit comments and questions is August 11, 2021

Binod.Basnet@dot.state.fl.us



**FDOT District IV** 

3400 West Commercial Blvd



Fort Lauderdale, FL 33309

(954)777-4146 / (866)336-8435 ext. 4146



https://www.d4fdot.com/bcfdot/sr\_a1a\_mobility\_improvements\_project.asp











### From Southern Town Limits of Hillsboro Beach to SE 3<sup>rd</sup> Street Broward County, Florida

# **QUESTION & ANSWER SESSION**

# We welcome your comments, the project team is available to answer your questions















From Southern Town Limits of Hillsboro Beach to SE 3<sup>rd</sup> Street
Broward County, Florida

# **SUBMITTING COMMENTS AND QUESTIONS**

### **Online participants**

- 1. Written Type in **Question box** on Control Panel
- 2. Verbal Request to speak:
  - a. Click Raise Hand button on Control Panel
  - b. Unmute your microphone when your name is called
  - c. Participants calling in via **phone** can press \*86 to unmute themselves

### **In-person participants**

- 1. Written Complete a Comment Form
- 2. Verbal Fill out and submit a Speaker Request Card









Raise Hand button





From Southern Town Limits of Hillsboro Beach to SE 3<sup>rd</sup> Street Broward County, Florida

# THANK YOU FOR JOINING US

This concludes the presentation portion of the Hybrid (Virtual/In-Person)
Public Meeting for the A1A Mobility Improvements Project.







